Appendix 1



RECORD OF TITLE UNDER LAND TRANSFER ACT 2017 FREEHOLD



Guaranteed Search Copy issued under Section 60 of the Land Transfer Act 2017

IdentifierNA27D/593Land Registration DistrictNorth AucklandDate Issued31 July 1974

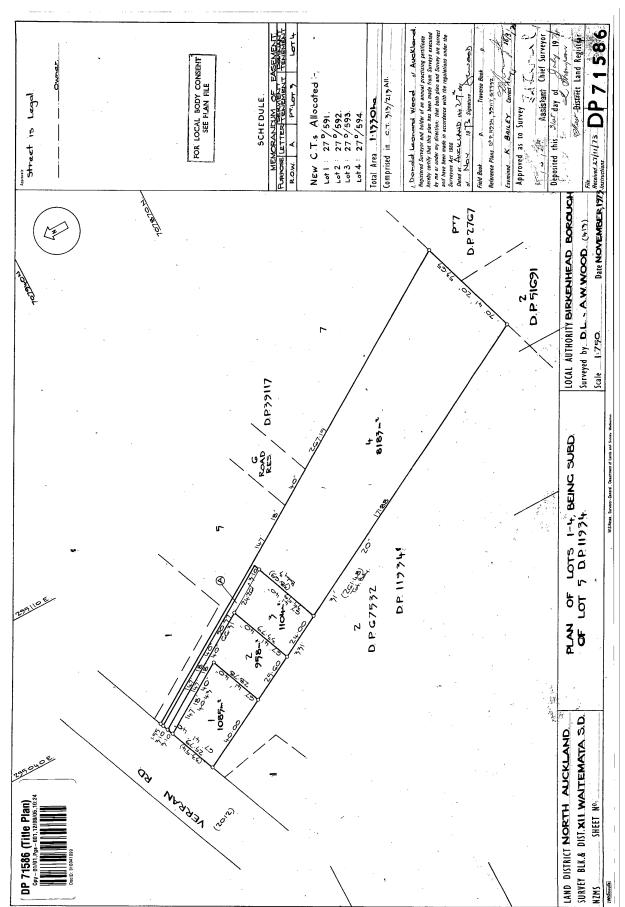
Prior References NA313/213

Estate	Fee Simple
Area	1104 square metres more or less
Legal Description	Lot 3 Deposited Plan 71586
Registered Owners	
Katzofia Limited	

Interests

Subject to a right of way over part marked A on DP 71586 specified in Easement Certificate 164950.2 - 31.7.1974 at 12.14 pm

The easements specified in Easement Certificate 164950.2 are subject to Section 351E (1) (a) Municipal Corporations Act 1954



Identifier



RECORD OF TITLE UNDER LAND TRANSFER ACT 2017 CROSS LEASE



Guaranteed Search Copy issued under Section 60 of the Land Transfer Act 2017

Identifier	NA30C/682
Land Registration District	North Auckland
Date Issued	06 November 1974

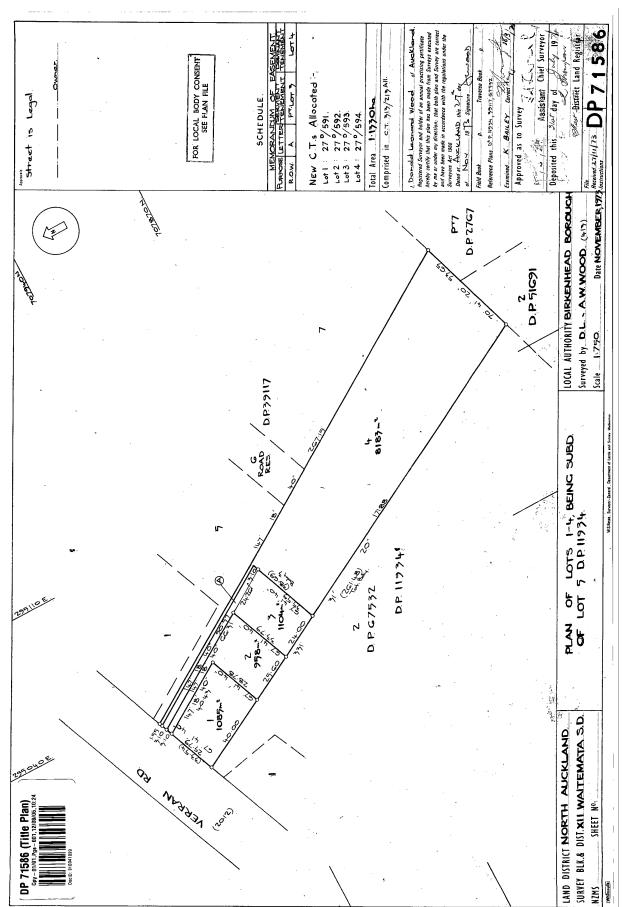
Prior References NA27D/592

Estate Area Legal Description Registered Owners Katzofia Limited	Fee Simple - 1/2 share 958 square metres more or less Lot 2 Deposited Plan 71586		
Estate	Leasehold	Instrument	L 170487.3
Legal Description	Flat 1 Deposited Plan 74705 and Garage Deposited Plan 74705	Term	999 years as from and including 1.11.1974
Registered Owners Katzofia Limited			

Interests

170487.3 Lease of Flat 1 and Garage DP 74705 Term 999 years as from and including 1.11.1974 Composite CT NA30C/682 issued - 6.11.1974 (Affects Fee Simple)

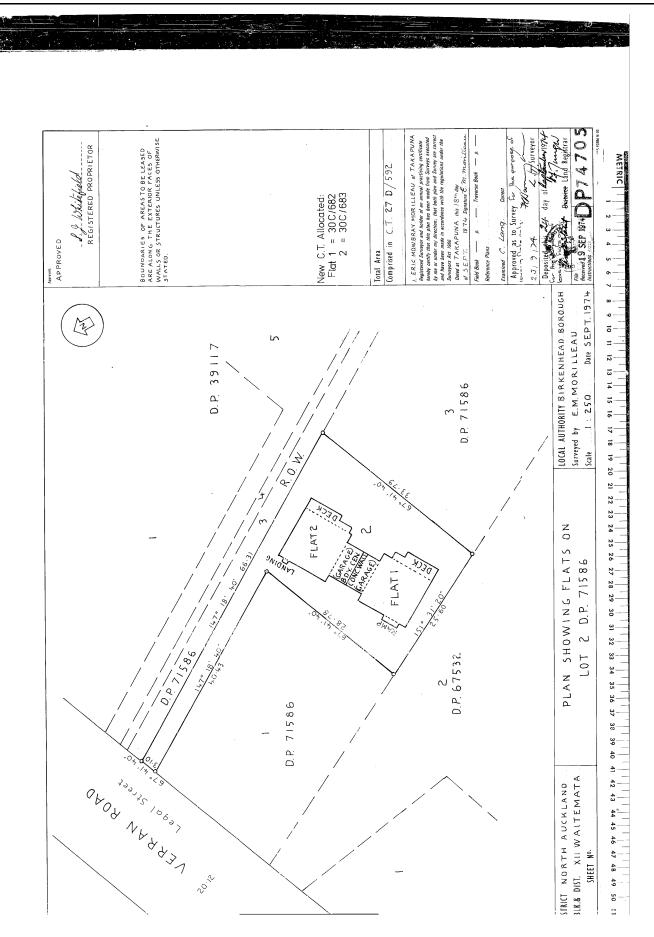
170487.4 Lease of Flat 2 Composite CT NA30C/683 issued - 6.11.1974 (Affects Fee Simple)



NA30C/682

Identifier

4





RECORD OF TITLE UNDER LAND TRANSFER ACT 2017 CROSS LEASE



R.W. Muir Registrar-General of Land

Guaranteed Search Copy issued under Section 60 of the Land **Transfer Act 2017**

Identifier	NA30C/683
Land Registration District	North Auckland
Date Issued	06 November 1974


Prior References NA27D/592

Estate Area Legal Description Registered Owners Katzofia Limited	Fee Simple - 1/2 share 958 square metres more or less Lot 2 Deposited Plan 71586		
Estate	Leasehold	Instrument Term	L 170487.4 999 years as from and including 1.11.1974
Legal Description	Flat 2 Deposited Plan 74705 and Garage Deposited Plan 74705		, , , , , , , , , , , , , , , , , , ,
Registered Owners Katzofia Limited			

Interests

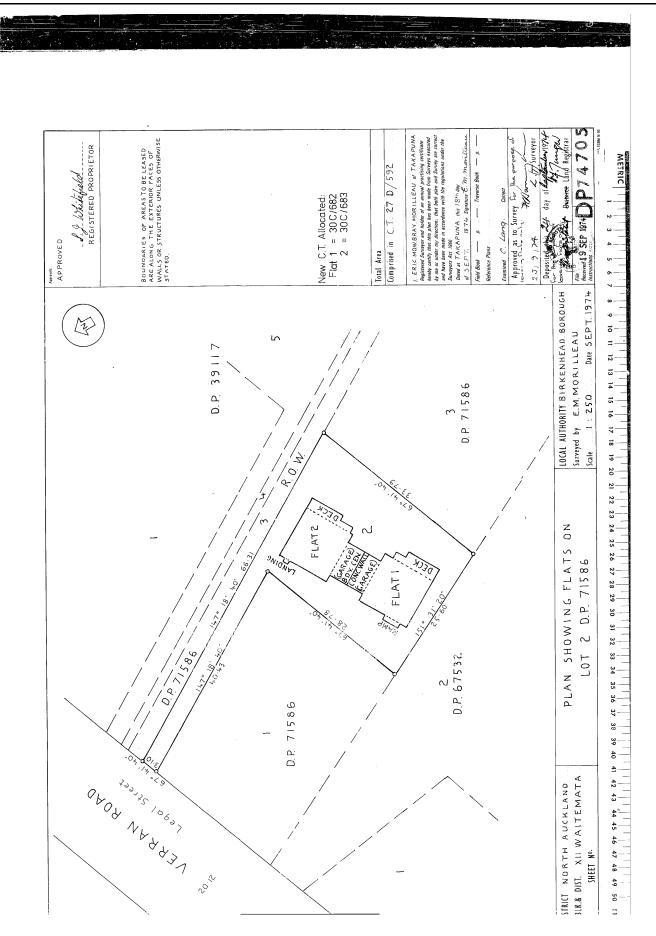
170487.3 Lease of Flat 1 Composite CT NA30C/682 issued - 6.11.1974 (Affects Fee Simple)

170487.4 Lease of Flat 2 and Garage DP 74705 Term 999 years as from and including 1.11.1974 Composite CT NA30C/683 issued - 6.11.1974 (Affects Fee Simple)



NA30C/683

Identifier





RECORD OF TITLE UNDER LAND TRANSFER ACT 2017 FREEHOLD



Guaranteed Search Copy issued under Section 60 of the Land **Transfer Act 2017**



NA88C/193 Identifier Land Registration District North Auckland **Date Issued** 10 April 1992

Prior References NA27D/594

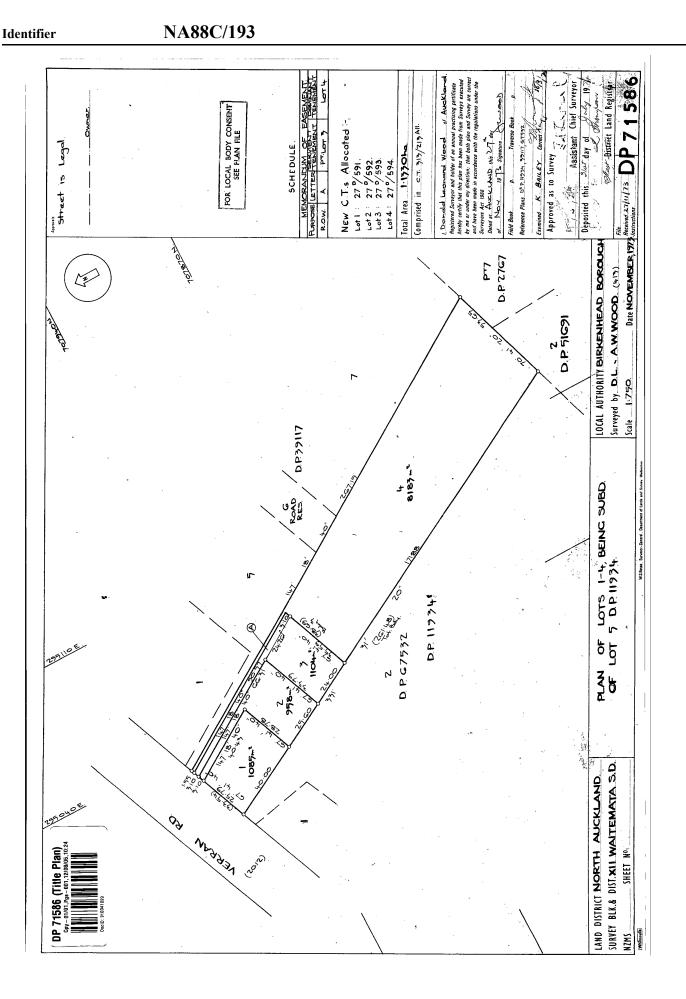
Estate	Fee Simple - 6/7 share
Area	8183 square metres more or less
Legal Description	Lot 4 Deposited Plan 71586
Registered Owners	
Moda Properties Limi	ted

Interests

Appurtenant hereto is a right of way specified in Easement Certificate 164950.2

The easements specified in Easement Certificate 164950.2 are subject to Section 351E (a) Municipal Corporations Act 1954

D205427.3 Lease of Flat 1 DP 184119 Term 999 years commencing on 1.9.1997 Composite CT NA115A/320 issued -16.10.1997 at 10.20 am (Affects Fee Simple)



Transaction ID 237054 Client Reference sbosworth001

10



RECORD OF TITLE UNDER LAND TRANSFER ACT 2017 FREEHOLD



Guaranteed Search Copy issued under Section 60 of the Land Transfer Act 2017

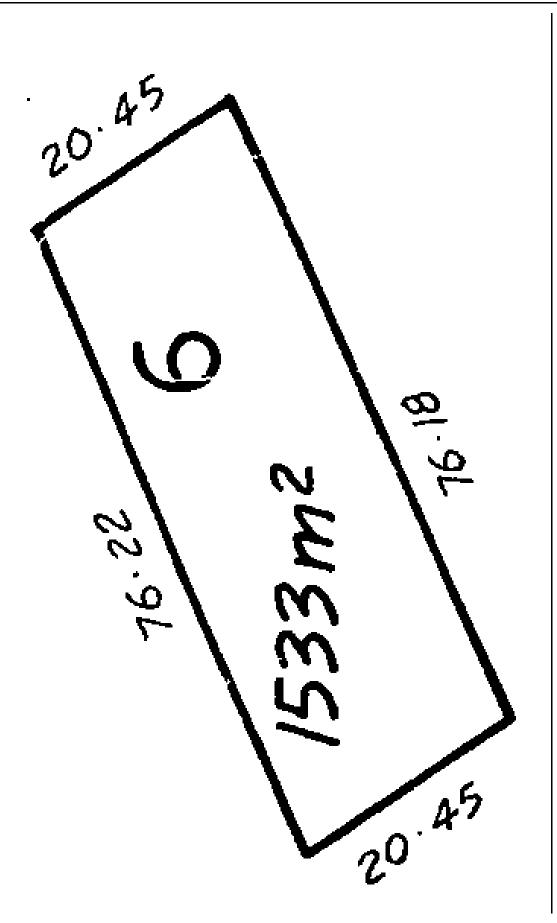


IdentifierNA90D/97Land Registration DistrictNorth AucklandDate Issued14 July 1992

Prior References NA314/93

Estate	Fee Simple
Area	1533 square metres more or less
Legal Description	Lot 6 Deposited Plan 39117
Registered Owners	
Moda Properties Limit	ted

Interests





RECORD OF TITLE UNDER LAND TRANSFER ACT 2017 CROSS LEASE



R.W. Muir Registrar-General of Land

Guaranteed Search Copy issued under Section 60 of the Land **Transfer Act 2017**

Identifier	NA115A/320		
Land Registration District	North Auckland		
Date Issued	16 October 1997		

Prior References NA88C/193

Estate Area Legal Description Registered Owners Katzofia Limited	Fee Simple - 1/7 share 8183 square metres more or less Lot 4 Deposited Plan 71586		
Estate	Leasehold	Instrument Term	L D205427.3 999 years commencing on 1.9.1997
Legal Description Registered Owners Katzofia Limited	Flat 1 Deposited Plan 184119		

Interests

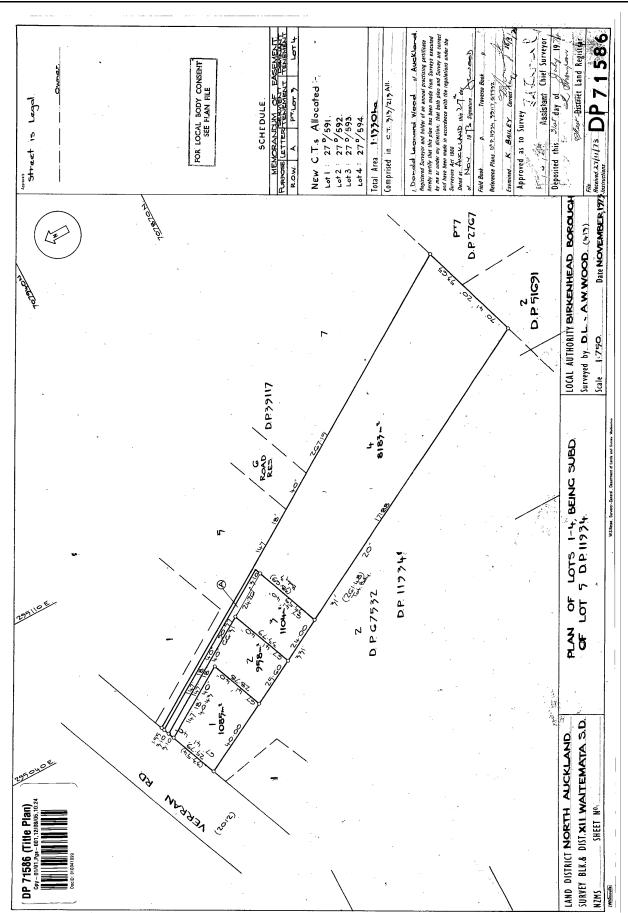
Appurtenant hereto is a right of way specified in Easement Certificate 164950.2

The easements specified in Easement Certificate 164950.2 are subject to Section 351E (1) (a) Municipal Corporations Act 1954

D205427.3 Lease of Flat 1 DP 184119 Term 999 years commencing on 1.9.1997 Composite CT NA115A/320 issued -16.10.1997 (Affects Fee Simple)

Approvals Restread neaver lacs The first of the restriction neaver lacs Is neaver set of the restriction of the restored matching of the restored of the restored of the restored matching of the restored of th	RUD SKOM IS LEGN. RUD SKOM IS LEGN. RALES OF CHERRER MULS STRUCTURES AND ROD'S MASS OFFICIENCE CHERRER MULS STRUCTURES AND ROD'S MASS OFFICIENCE SKOM. LAND COPENNT BUJADNESS RELIDING STREAM, WALS AT GROUPO LEVEL OFFICIENCE STOPM. COPENNT BUJADNESS RELIDING ATTERNUL WALS AT GROUPO LEVEL DIREMOSS STOPM.	60 V 85 2 3 5	d and <u>MAN W</u> the <u>Ann March</u> and <u>ban</u> Field ban. Emined <u>Pan</u> . Correct <u>Accellence</u> Approved as to Survey <u>22, 129, 129</u> . Depussible this <u>480</u> day of <u>orneaser</u> 1999.	CITY OF A District Land Registrar A CITY OF A DIStrict Land Registrar Reveal 21 sup 997 DP 1 84, 119 are no s persons what serves are no s persons what serves are no serves what serves are no
COMMON AREA wreat 1955 and 195	C DIAGRAM SHOWING FIXES TO COVENANT BOUNDARIES SCALE 1400	BASEMENT FLOR PLAN	Preserve the second sec	NORTH SHORE SURVEYORS LTD Date MAY 1997
	BD 39117 BD 39117 ROAD RESERVE	LILLEE do	2 DP 57691	1 ON LOT 4 DP 71586
	DP 67532	379701 379701		LAND DISTRICT NORTH AUCKLAND FLAT Survey Bik & Dist. XII WAITEMATA FLAT NZMS 261 Sheet Record Map No.

Identifier



Client Reference sbosworth001

15

NA115A/320



RECORD OF TITLE UNDER LAND TRANSFER ACT 2017 FREEHOLD



Guaranteed Search Copy issued under Section 60 of the Land Transfer Act 2017



IdentifierNA1067/146Land Registration DistrictNorth AucklandDate Issued20 March 1953

Prior References NA182/98

NA314/93

EstateFee SimpleArea1.4038 hectares more or lessLegal DescriptionLot 5 and Lot 7 Deposited Plan 39117Registered OwnersImage: Comparise Compa

Interests

Fencing Agreement in Transfer 132323 Fencing Agreement in Transfer 61248

