

## **RECORD OF TITLE**

115101,082





### RECORD OF TITLE UNDER LAND TRANSFER ACT 2017 FREEHOLD



R.W. Muir Registrar-General of Land

**Search Copy** 

Identifier927606Land Registration DistrictHawkes BayDate Issued28 February 2020

**Prior References** HBM4/625

EstateFee SimpleArea8.7901 hectares more or lessLegal DescriptionLot 1 Deposited Plan 545750Registered OwnersImage: Comparison of the state of the

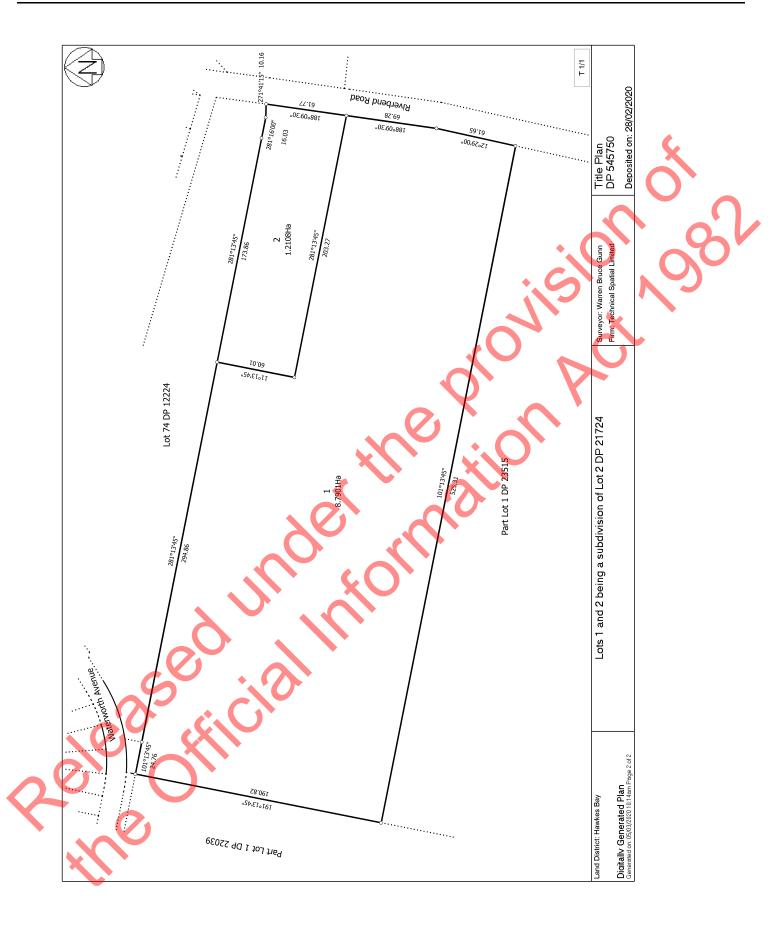
Raymond Young

Interests

Appurtenant hereto are rights to take water and convey water specified in Easement Certificate 553419.4 - 28.2.1991 at 2.30 pm

Transaction ID 64003015 Client Reference H20200093 - Riverbend

Identifier





## **RECORD OF TITLE UNDER LAND TRANSFER ACT 2017 FREEHOLD**



Ř.W. Mu Registrar-General of Land

**Part-Cancelled** 

**Search Copy** 

Identifier

HBP4/1097

23 August 1993

Land Registration District Hawkes Bay **Date Issued** 

**Prior References** HBP1/346

Fee Simple 5.0000 hectares more or less Lot 1 Deposited Plan 23515 Legal Description

#### **Registered Owners**

Melody Lyn Townsend, Thomas Michael Semmens and WTR Trustee Services Limited

#### Interests

Estate

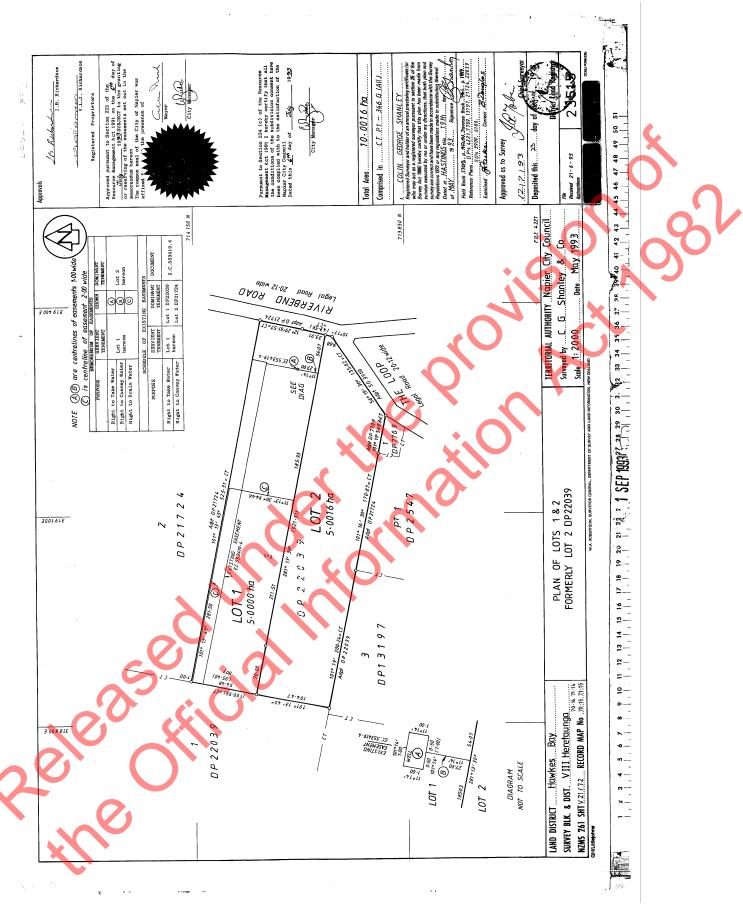
Area

Subject to rights to take and convey water over part specified in Easement Certificate 553419.4

Subject to a right to take water over part marked A and a right to convey water over part marked B and a right to drain water over part marked C on DP 23515 specified in Easement Certificate 594363.2 - 23.8.1993 at 2.00 pm

7641327.3 Gazette Notice 2007 page 3311 declaring Section 3 SO 368373 (0.1905 ha) is hereby acquired for drainage purposes and vested in the Napier City Council CIR 396347 issued - 4.12.2007 at 9:00 am

8457883.4 Mortgage to ASB Bank Limited - 8.4.2010 at 12:17 pm



HBP4/1097

Identifier

Transaction ID 64003016 Client Reference H20200093 - Riverbend



## RECORD OF TITLE UNDER LAND TRANSFER ACT 2017 FREEHOLD



R.W. Muir Registrar-General of Land

Search Copy

Identifier	270171
Land Registration District	Hawkes Bay
Date Issued	16 January 2007

**Prior References** HBD3/551

HBP1/345

# EstateFee SimpleArea8.5727 hectares more or lessLegal DescriptionLot 1 Deposited Plan 366576 and Part Lot

1 Deposited Plan 22039

#### **Registered Owners**

David Eric Dooney as to a 1/6 share

Peter James Dooney as to a 7/36 share

Terence Lawrence Dooney as to a 7/36 share

Michael Prior Dooney as to a 7/36 share

Peter James Dooney, Terrence Lawrence Dooney, Michael Prior Dooney and David Eric Dooney as to a 1/4 share

#### Interests

Subject to Section 59 Land Act 1948 (affects Lot 1 DP 366576)

Subject to a right (in gross) to convey electric power over part Lot 1 DP 22039 marked F on DP 22039 in favour of The Hawkes Bay Electric Power Board created by Transfer 553419.2 - 28.2.1991 at 2.30 pm

The easements created by Transfer 553419.2 are subject to Section 309 (1) (a) Local Government Act 1974 Subject to a right of way over part Lot 1 DP 366576 marked B, D on DP 366576 created by Transfer 553419.3 - 28.2.1991

at 2.30 pm

Appurtenant to part Lot 1 DP 22039 is a right of way created by Transfer 553419.3 - 28.2.1991 at 2.30 pm

Appurtement to part Lot 1 DP 22039 is a right to take water and convey water specified in Easement Certificate 553419.4 - 28.2.1991 at 2.30 pm

613588.3 Mortgage to Bank of New Zealand - 22.9.1994 at 1.50 pm (affects part Lot 1 DP 22039)

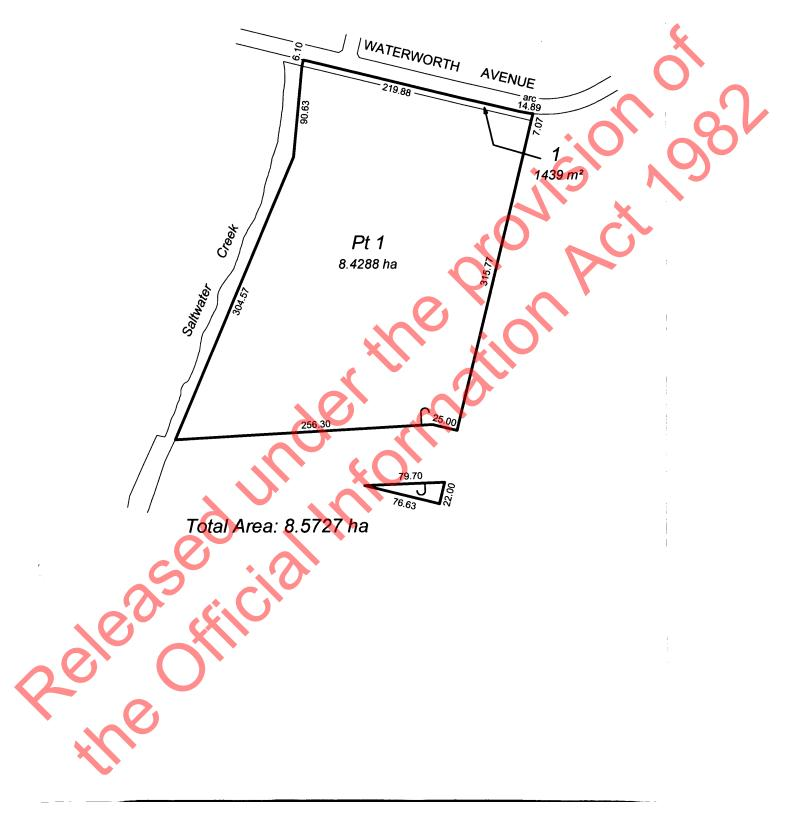
Subject to a right to convey electricity in gross over part Lot 1 DP 366576 marked A, B, C on DP 366576 in favour of Unison Network's Limited created by Easement Instrument 7190150.1 - 16.1.2007 at 9:00 am

The easement created by Easement Instrument 7190150.1 is subject to Section 243 (a) Resource Management Act 1991

Fencing Covenant in Transfer 7190150.3 - 16.1.2007 at 9:00 am (affects Lot 1 DP 366576)

Subject to Section 241(2) and Sections 242(1) and (2) Resource Management Act 1991(affects DP 366576)





-